Scottish Trunk Road Network Management Contract

Schedule 2 - Scope - Appendix 1 Introduction

Attachments

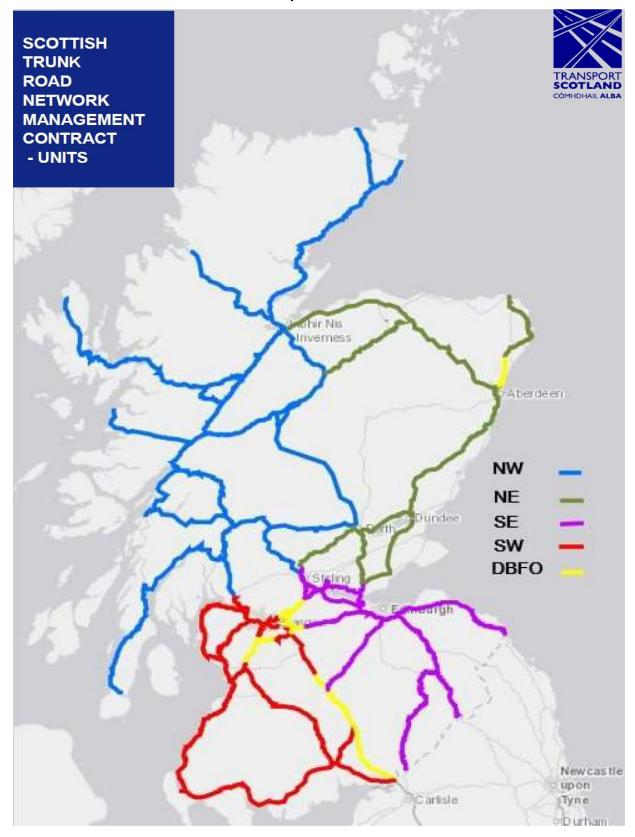
North East Unit



Table of Contents

Attachment 1.1 Scottish Trunk Road Map	3
Attachment 1.2 Trunk Roads Inside Boundaries of Unit at Commenceme	
Attachment 1.3 Trunk Road Boundaries	
Attachment 1.4 Trunk Roads Outside Boundaries of Unit at Commencer Service Date	
Attachment 1.5 Trunk Roads Excluded from Unit	20
Attachment 1.6 Statutory Functions Delegated to Operating Company	22
Attachment 1.7 Statutory Functions Retained by Scottish Ministers	29
Attachment 1.8 Local Requirements in Relation to Transfer and Suspensional Company Responsibilities	

Attachment 1.1 Scottish Trunk Road Map



Attachment 1.2 Trunk Roads Inside Boundaries of Unit at Commencement of Service Date

Table 1.2.1 Trunk Roads Inside Boundaries of Unit at Commencement of Service Date

Item	Description
1	M90/A90 Inverkeithing – Fraserburgh Trunk Road from Junction 3 Halbeath of the M90 with the A92 at Ordnance Survey co-ordinates 312922, 689104 leading generally northwards for a distance of 151 kilometres or thereby to the
	end of Stonehaven Bypass Ordnance Survey Co-ordinates 387640, 787350 and north from and including, Ellon Roundabout Ordnance Survey co-ordinates 396930, 828860 to Fraserburgh Ordnance Survey Co-ordinates 399670, 867110, but excluding its junction with the A98 at High Street Fraserburgh and including (1) that part of the said Trunk Road branching generally north-westwards south of Perth for a distance of 4 kilometres or thereby to its junction with the A9 at but excluding Broxden Roundabout Perth and (2) that part of the said Trunk Road also known as the A85 Barnhill Interchange (Westbound), Perth being the slip roads leading to and from the said Trunk Road branching generally westwards east of Perth for distance of 1 kilometre or thereby to their junction with the A85 at Ordnance Survey coordinates 312816,722037.
2	A92 East Fife Regional Road from its junction with the M90 at, and including Halbeath Roundabout, Dunfermline (M90 Junction 3) leading generally northeastwards for a distance of 19 kilometres or thereby to its junction with the A92/A972 Kirkcaldy-Dundee Trunk Road at and including Redhouse Roundabout Kirkcaldy.
3	A92/A972 Kirkcaldy – Dundee Trunk Road (1) from its junction with the A92 East Fife Regional Road at, but excluding, Redhouse Roundabout, Kirkcaldy leading generally northwards for a distance of 43 kilometres or thereby to its junction with the Tay Road Bridge at and including Tay Road Bridge Roundabout Newport-on-Tay and (2) from its junction with but excluding the roundabout beneath the Tay Road Bridge slip road viaduct on the westbound

	carriageway and from its junction with the slip road leading to the Tay Road Bridge on the eastbound carriageway at South Marketgait Dundee at Ordnance Survey co-ordinates 340579,730103 leading generally northeastwards then westwards for a distance of 5 kilometres or thereby to its junction with the A90 at but excluding Forfar Road Roundabout Dundee. and:
	(a) The length of the A92/A972 Trunk Road, eastbound carriageway at South Marketgait, Dundee from a point 173 metres or thereby to the east of Riverside Roundabout proceeding north-eastwards, for a distance of 224 metres or thereby.
	(b) The length of the A92/A972 Trunk Road, eastbound and westbound carriageways at South Marketgait, Dundee from a point 82 metres or thereby southwest of Trades Lane, Dundee proceeding north-eastwards, for a distance of 50 metres or thereby.
4	A95 Granish - Keith Trunk Road from and including its junction with the A9 at Granish leading generally north-eastwards for a distance of 76 kilometres or thereby to and including its junction with the A96 at Keith.
5	A96 Craibstone - Inverness Trunk Road from Craibstone Junction Ordnance Survey co-ordinates 387194, 811106, leading generally north-westwards for a distance of 155 kilometres or thereby to its junction with the A9 at but excluding Raigmore Interchange Inverness Ordnance Survey co-ordinates 268723,845641.
6	M9/A9 Edinburgh – Stirling – Thurso Trunk Road from the junction of the M9 and the A9 at and including Kier Roundabout Stirling leading generally north-eastwards for a distance of 46 kilometres or thereby to its junction with the A912 at and including Inveralmond Roundabout Perth.
7	A92 Stonehaven – A956 Charleston Trunk Road from the end of Stonehaven Bypass, Ordnance Survey co-ordinates 387640, 787350 generally northwards to Findon Junction, Ordnance Survey co-ordinates 392798, 798969.

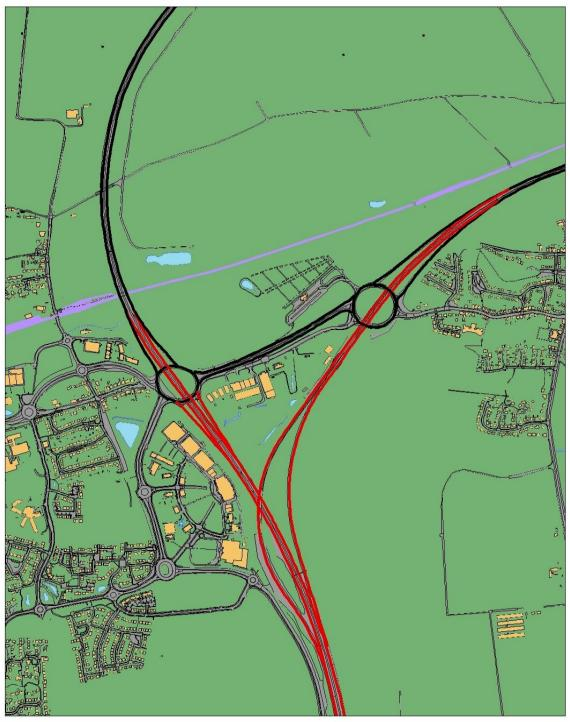
Attachment 1.3 Trunk Road Boundaries

	Table 1.3.1 Trunk Road Boundaries Drawing				
	Register				
em	Drawing title	Drawing Numbe			
1	M90/A92 Halbeath	1.3.1 - 001			
2	M9/A9 Kier Roundabout	1.3.1 - 002			
3	A9/A85 Perth	1.3.1 - 003			
4	Inveralmond Roundabout	1.3.1 - 004			
5	Stonehaven Junction with AWPR	1.3.1 - 005			
6	Chapel of Stoneywood (Craibstone) Roundabout	t 1.3.1 - 006			
7	A90 Ellon Roundabout 1.3.1 - 007				
8	Findon Junction, South of Aberdeen 1.3.1 - 008				
9	A9/A95 Aviemore	1.3.1 - 009			
10	A9/A96	1.3.1 - 010			
	Key:				
	Road inside unit :				
	Road outside unit :				

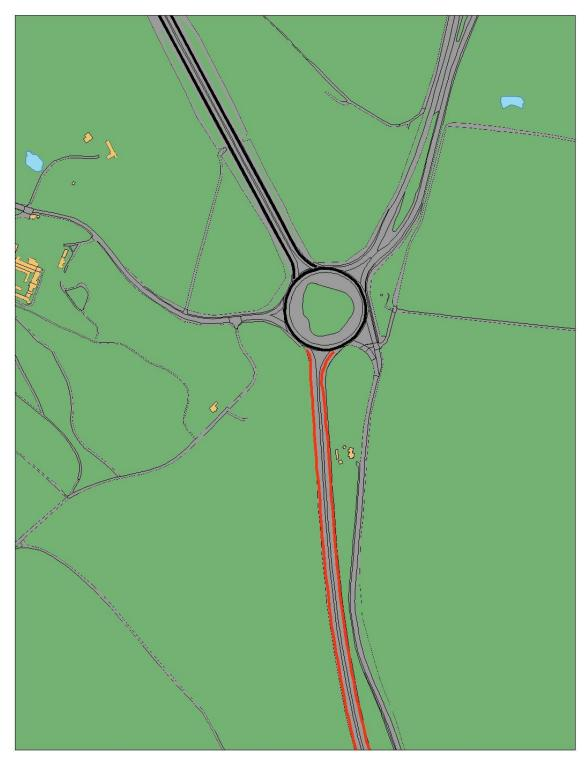
6

Drawing No 1.3.1 - 001 - M90/A92 Halbeath

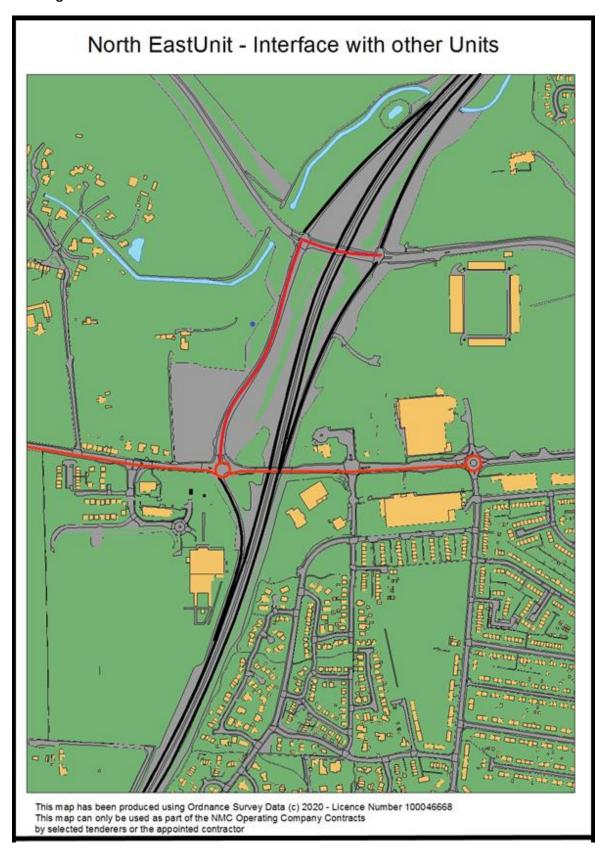
North EastUnit - Interface with other Units



Drawing No 1.3.1 - 002 - M9/A9 Kier Roundabout



Drawing No 1.3.1 - 003 - A9/A85 Perth

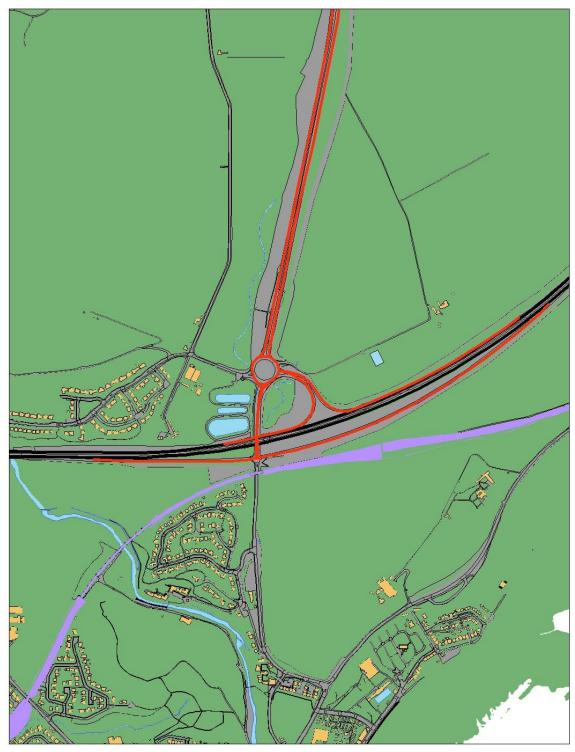


9

Drawing No 1.3.1 – 004 - Inveralmond Roundabout



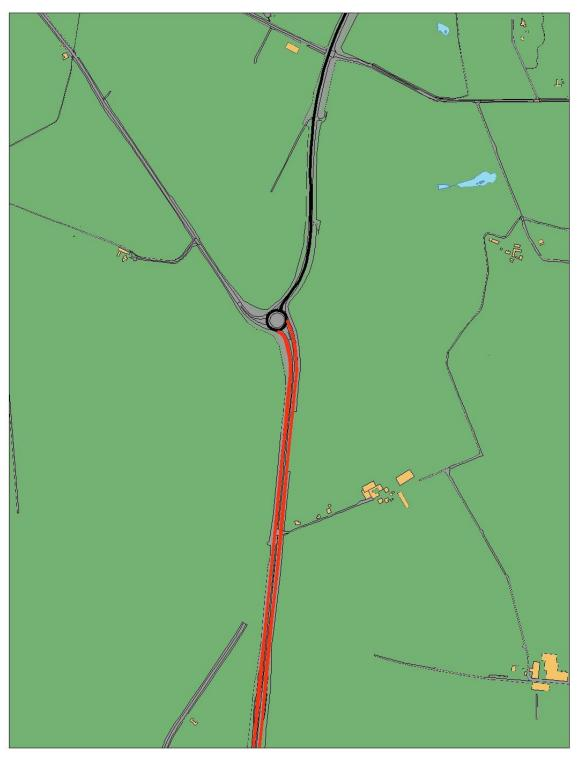
Drawing No 1.3.1 - 005 - Stonehaven Junction with AWPR



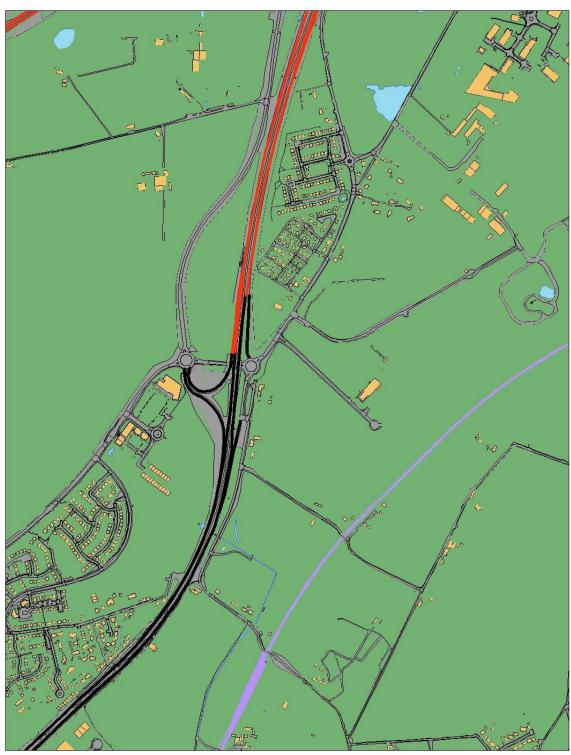
Drawing No 1.3.1 – 006 - Chapel of Stoneywood (Craibstone) Roundabout



Drawing No 1.3.1 – 007 - A90 Ellon Roundabout

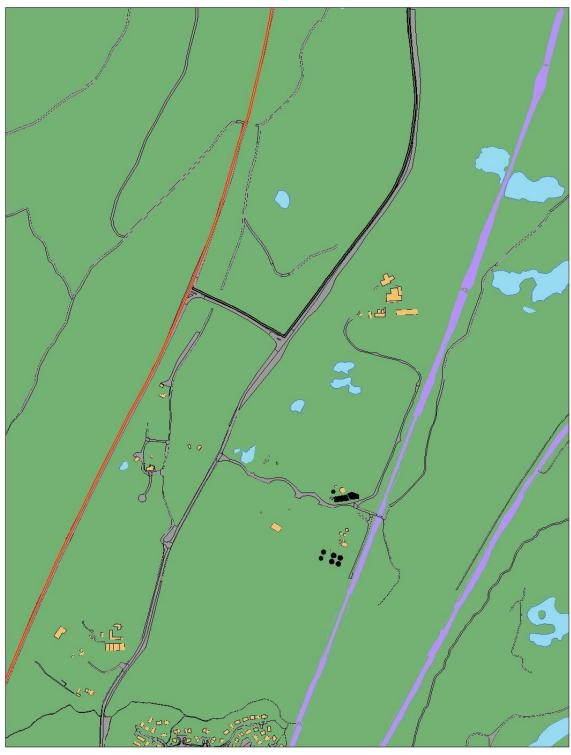


Drawing No 1.3.1 – 008 - Findon Junction, South of Aberdeen



Drawing No 1.3.1 009 – A9/A95 Aviemore

North EastUnit - Interface with other Units





Attachment 1.4 Trunk Roads Outside Boundaries of Unit at Commencement of Service Date

Table 1.4.1 Trunk Roads Outside Boundaries of Unit at Commencement of Service Date

Description
Mill Stone Culvert No. 2 underbridge at Greenloaning (Scottish Ministers' Structure reference number A9 120 C0) at Ordnance Survey co-ordinates 283800,707100.
Cardenden Outfall underbridge at Cardenden (Scottish Ministers' Structure reference number A92S 70 C26) at Ordnance Survey co-ordinates 322610,693886.
Dothan Culvert underbridge at Cluny (Scottish Ministers' Structure reference number A92S 100 C4) at Ordnance Survey co-ordinates 324960,694920.
Chapel Interchange Outfall underbridge at Chapel (Scottish Ministers' Structure reference number A92S 100 C11) at Ordnance Survey coordinates 325230,694740.
Sherrif Burn 1 underbridge at Kintore (Scottish Ministers' Structure reference number A96 90 C67) at Ordnance Survey co-ordinates 379179,814352.
Fochabers Old underbridge at Fochabers (Scottish Ministers' Structure reference number A96 409) at Ordnance Survey co-ordinates 334100,859500.

7	Alves Old Rail underbridge at Alves (Scottish Ministers' Structure reference number A96 481) at Ordnance Survey co-ordinates 312700,861700.
8	Areas of land used for:
	 landscaped areas as referred to in the routine maintenance and management function of the Integrated Roads Information System, and snow fences,
	in accordance with the provisions of this Contract.
9	Variable message sign Structures that are the responsibility of the Traffic Scotland Operator, listed in Table 1.4.2 "Structures out with the Trunk Road Boundary".
10	Structures that are the responsibility of Transport Scotland, listed in Table
10	1.4.2 "Structures outwith the Trunk Road Boundary".

Table 1.4.2 Structures Outside Boundaries of Unit at Commencement of ServiceDate

Item	Structure	Reference	Route	Easting	Northing	Location description
1	VMS	M90 10-11 G90	A85	313000	722000	A85E ¼ mile W of A90/M90 Int
2	VMS	M90 6-6 G11	A911	311200	702756	A91 1W ¼ mile E of M90 J6 Kinross
3	VMS	M90 6-6 G17	A911	311083	702586	A911W at M90 J6 Kinross
4	VMS	A977 0 G110	A907	293100	691100	A907E ¼ mile W of Gartarry R/A

Attachment 1.5 Trunk Roads Excluded from Unit

Table 1.5.1 Trunk Roads Excluded From Unit

Item	Description
1	Tay North Approach overbridge at Dundee (Scottish Ministers' Structure reference number A92 320) at Ordnance Survey co-ordinates 340500,730150.
2	Lochvaa New Road Overbridge (Scottish Ministers structure ref number A95 10) at OS co-ordinates 291000, 817300.
3	Inveramsay Road Overbridge (SM structure ref number A96 220) at Ordnance Survey co-ordinates 373440, 825515.
4	Huntly Road Overbridge (SM ref A96 290) at Ordnance Survey coordinates 353200, 839200.
5	Nairn New Road Overbridge (SM ref A96 530) at Ordnance Survey coordinates 289000, 856365.
6	Lochymuir Road Overbridge (SM ref A985 50) at Ordnance Survey coordinates 307646, 684660.

7	Forres Footbridge Overbridge (SM ref A96 490 F) at Ordnance Survey Co-ordinates 304581,859618
8	The electronic components of variable message signs and cameras that are the responsibility of the Traffic Scotland Operator. (For the avoidance of doubt, variable message sign and camera Structures are the responsibility of the Operating Company.)

21 Schedule 2

Attachment 1.6 Statutory Functions Delegated to Operating Company

Table 1.6.1 Various Legislation

Item	Description
1.	The function of the Secretary of State as roads authority conferred by or under
	section 2 of the Local Government (Omnibus Shelters and Queue Barriers)
	(Scotland) Act 1958(1) (power of roads authority to consent to provision of
	omnibus shelters etc. on roads) in relation to giving and withholding consent and
	attaching conditions to any consent.
	The first time of the County of Ctate on words with only and surface of the county of
2.	The function of the Secretary of State as roads authority conferred by or under
	section 25(2) of the Water (Scotland) Act 1980(2) (power of roads authority to
	consent to provision of drinking fountains or troughs on roads) in relation to giving and withholding consent.
3.	The function of the Secretary of State as a person having an interest in land as
	roads authority conferred by or under section 7(4) of the Litter Act 1983(3) (power
	of persons having an interest in land to consent to placing litter bins thereon) in
	relation to giving and withholding consent and arranging terms of any consent.
4.	The function of the Secretary of State as traffic authority conferred by or under
	section 65(1) of the Road Traffic Regulation Act 1984(4) (power of traffic authority
	to place traffic signs on or near roads) in relation to the power to cause or permit
	traffic signs to be placed on or near a road.

Table 1.6.2 Roads (Scotland) Act 1984

Item	Description
5.	The functions of the Secretary of State as roads authority conferred by or under the following provisions of the Roads (Scotland) Act 1984(5):—
	(a) section 2(1) (powers and duties of the Secretary of State with respect to trunk roads etc.);
	(b) section 4(1) (power of the Secretary of State to enter into agreements with
	local roads authorities for them to carry out his functions as roads authority
	for trunk roads etc.) but only for carrying out those roads authority functions
	specified in sub-paragraph (a) above and sub-paragraphs (c) to (aj) below;
	(c) section 34 (duty of roads authority with respect to snow and ice on roads);
	(d) section 50 (power of roads authority to plant trees, shrubs etc within road boundary);
	(e) section 51 (power of roads authority to consent to persons planting trees,
	shrubs etc. within road boundary);
	(f) section 56(7) (power of roads authority to consent to works and excavations in roads);
	(g) section 57(8) (power of roads authority with respect to dangerous works in roads);

(11)	section 58 (power of roads authority to permit occupation of parts of roads
(,	deposit of building materials etc.);
(i)	section 59(9) (power of roads authority with respect to obstructions in road
(j)	section 60(10) (power of roads authority to fence and light obstructions and excavations in roads on default of person required to do so and to recover expenses thereof);
(k)	section 61(11) (power of roads authority to give permission to place and maintain etc. appliances in roads);
(1)	section 63 (power of roads authorities with respect of new accesses over verges and footways);
(m)) section 64 (power of roads authority to consent to statutory undertakers us appliances or vehicles on footways, footpaths and cycle tracks);
(n)	section 66 (power of roads authorities with respect to maintenance of vault and cellars etc. under roads);
(o)	section 67 (power of roads authority with respect to doors etc opening outwards into roads);
	section 85(12) (power of roads authority to permit deposit of builders' skips

(q)	section 86 (power of roads authority to remove or reposition builders' skips and
	to recover the expenses thereof);
(r)	section 87 (power of roads authority with respect to unauthorised structures
	erected on roads);
	,
(S)	section 88 (power and duty of roads authority with respect to projections
	impeding or endangering road users);
(t)	section 89 (power and duty of roads authority with respect to accidental
	obstructions in roads);
(u)	section 90 (power of roads authority to consent to placing bridges, beams, rails,
	pipes, cables etc. over roads);
	11100,000
(v)	
	vegetation and fences etc. or from inadequate retaining walls) except sub-
	section (5);
(w	section 92 (power of roads authority with respect to trees etc. planted within 5
	metres of edge of carriageways);
(x)	section 93 (power of roads authority to protect road users from roadside
	dangers);
	dangoroj,
(y)	
	occupiers, to fill in unnecessary roadside ditches);
(z)	section 95 (power of roads authority to recover expenses of removing mud
	etc. deposited from vehicles onto roads so as to be dangerous);

(aa)	section 98(13) (power of roads authority with respect to stray and other animals on roads);
(ab)	section 99 (power of roads authority with respect to the prevention of flow owater etc. onto roads);
(ac)	section 120 (duty of road authority to have regard to the needs of disabled and blind persons when executing works etc. in roads);
(ad)	section 141 (power of roads authority to execute works etc. on default of person required to do so) but only in relation to those functions specified in the foregoing sub-paragraphs of this paragraph.

Table 1.6.3 New Roads and Street Works Act 1991

Item	Description
6.	The functions of the Secretary of State as road works authority conferred by or under the following provisions of the New Roads and Street Works Act 1991(14):—
	(a) section 109 (power of road works authority to permit execution of works and power to substitute existing permission with new one);
	(b) section 115 (power of road works authority to give directions as to timing of road works);
	(c) section 117 (power of road works authority to restrict road works following substantial works carried out for road purposes);
	(d) section 118 (duty of road works authority to co-ordinate execution of works of all kinds on roads);
	(e) section 122 (power of road works authority to designate roads as having special engineering difficulties);
	(f) section 123 (power of road works authority to designate roads as traffic sensitive);
	(g) section 131 (power of road works authority with respect to reinstatement of roads by undertakers).

Table 1.6.4 Local Government etc. (Scotland) Act 1994

Item	Description
7.	The function of the Secretary of State conferred by or under section 150 of the
	Local Government etc. (Scotland) Act 1994(16) (power of the Secretary of State to
	place mandatory traffic signs on roads in extraordinary circumstances).

Attachment 1.7 Statutory Functions Retained by Scottish Ministers

Table 1.7.1 Roads (Scotland) Act 1984

Descr	ription
Thef	unctions of the Constant of Ctate on woods suith with conformed by an under
	unctions of the Secretary of State as roads authority conferred by or under llowing provisions of the Roads (Scotland) Act 1984(5):—
(a)	section 24 (power of roads authority to alter levels of roads);
(b)	section 25 (duty of roads authority to provide footways);
(c)	section 28 (power of roads authority to provide fences etc. to safeguard users of roads);
(d)	section 29 (further provisions as to fences etc.);
(e)	section 30 (power of roads authority to provide barriers or other works for protecting roads against hazards of nature);
(f)	section 35(6) (power of roads authority to provide lighting for roads);
	The futhe form

Table 1.7.2 New Roads and Street Works Act 1991

Item	Descri	otion
2.	The fu	nctions of the Secretary of State as road works authority conferred by or
	under t	the following provisions of the New Roads and Street Works Act 1991(14):—
	(a)	section 109 (power of road works authority to permit execution of works
		and power to substitute existing permission with new one);
		Operating Company to provide advice on any conditions to be attached to permissions provided by Scottish Ministers,
		pormissions provided by essential initiations,
	(b)	section 112(B) (duty to enter certain information in the Scottish Roads
		Works Register) as amended by the Transport Scotland Act 2005;
		Operating Company to enter into the Scottish Road Works Register all the
		information which is the duty of the Scottish Ministers
	(c)	section 115 (3), (5), (6) (Power to give directions as to timing of works)
		Operating Company to provide information on any appeals against
		directions as to timing of works, offences and advice on any actions to be taken by Scottish Ministers.
	(d)	section 117 (6) (Restrictions on works following substantial works carried
		out for road purposes)
		Operating Company to provide information on any offences and advice on
		any actions to be taken by Scottish Ministers.

(e) section 123 (2) (Traffic sensitive roads)
Operating Company to provide assistance as may be required to enable the Scottish Ministers to carry out the Statutory Functions
(f) section 131 (3), (4) (Powers of road works authority in relation to reinstatement)
Operating Company to provide information in relation to any costs to be recovered from Undertakers and advice on any actions to be taken by Scottish Ministers.

Table 1.7.3 Environmental Protection Act 1990 (As Amended)

Item	Description
3.	The functions of the Secretary of State as read works outhority conformed by or
э.	The functions of the Secretary of State as road works authority conferred by or under the following provisions of the Environmental Protection Act (1990) (As amended)
	(a) Section 89 Duty to keep land and highways clear of litter etc.
	Operating Company to keep the Trunk Roads of the Unit clear of litter and in accordance with Code of Practice for Litter and Refuse (Scotland) 2018

Attachment 1.8 Local Requirements in Relation to Transfer and Suspension of Operating Company Responsibilities

None