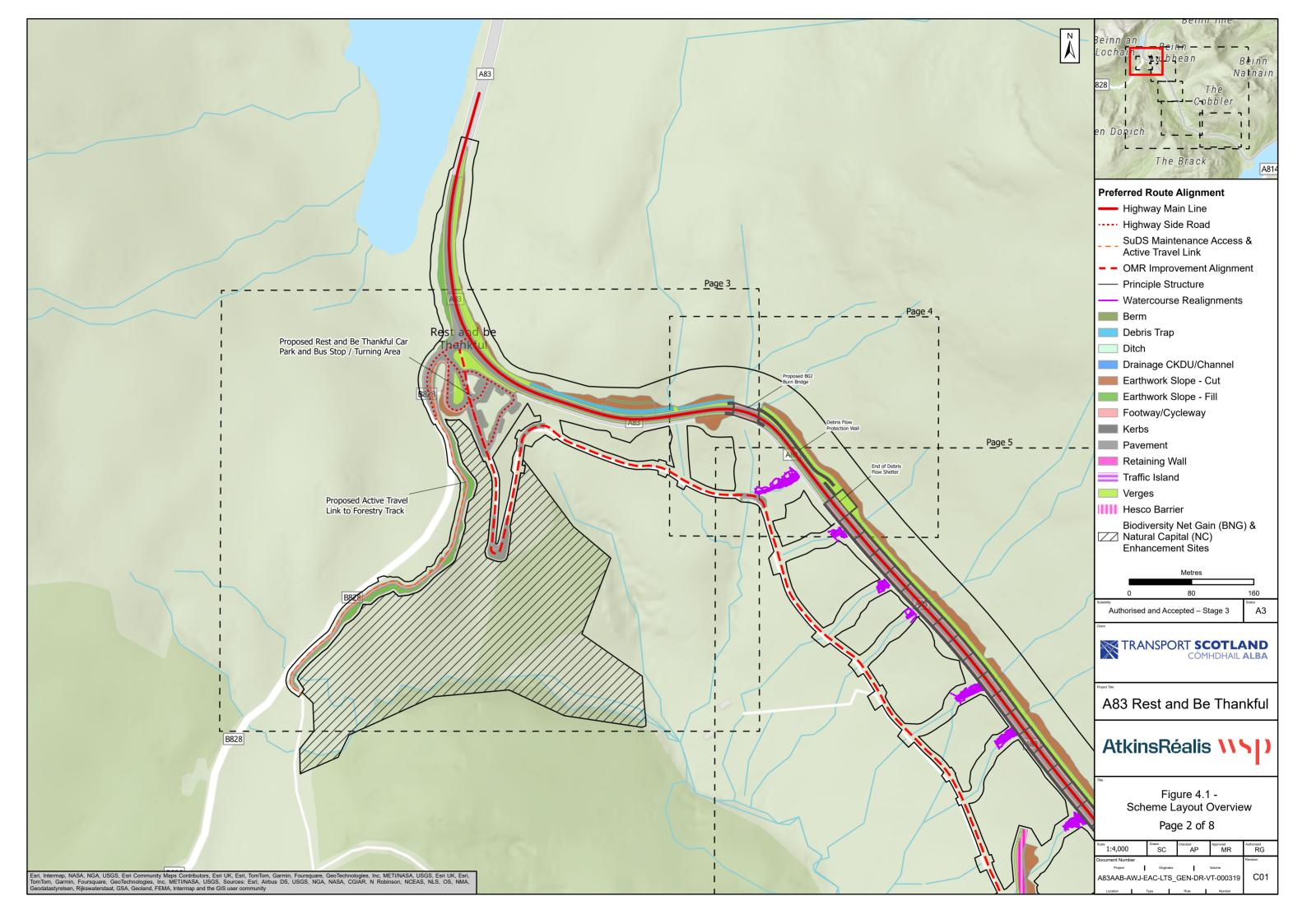
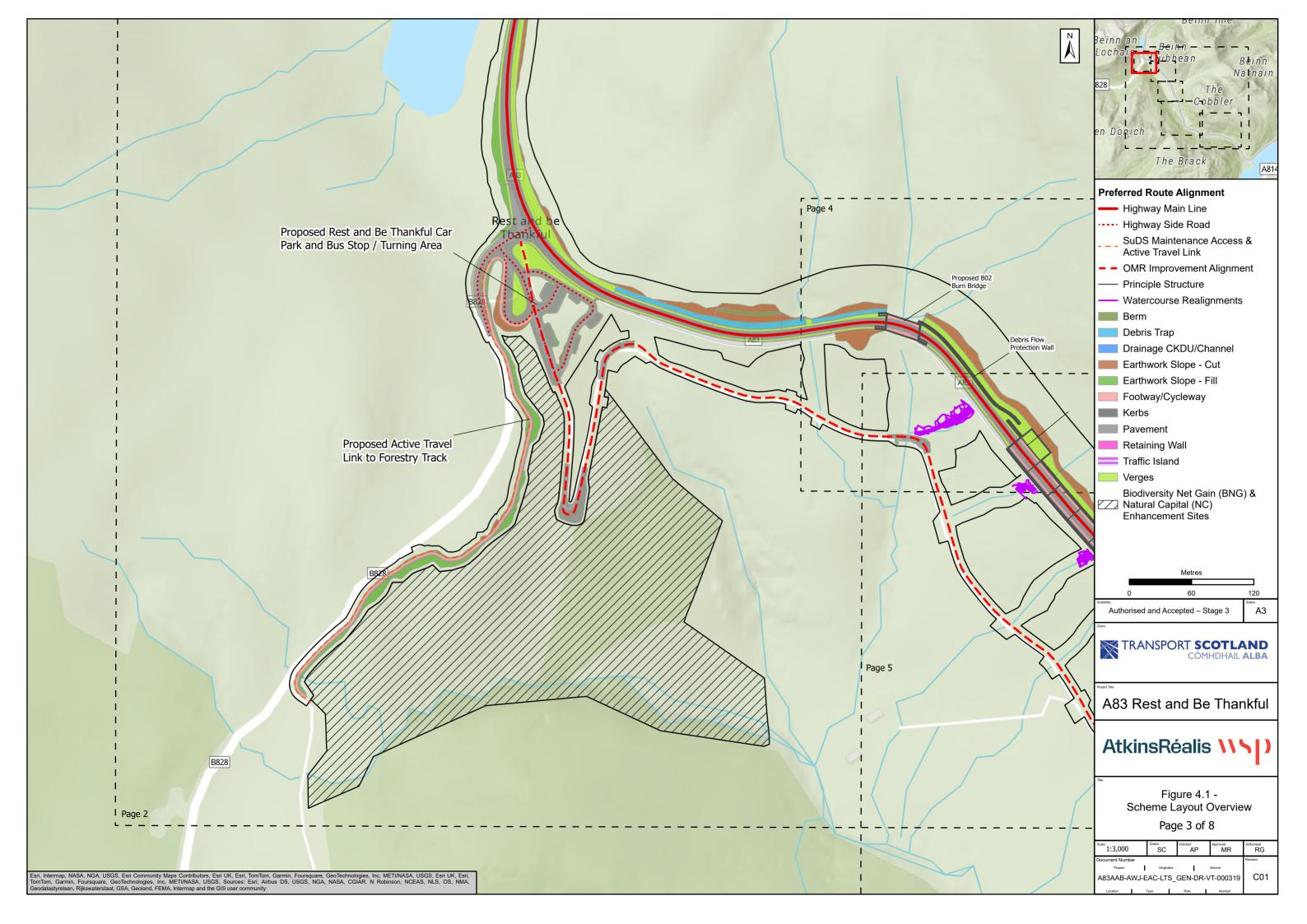
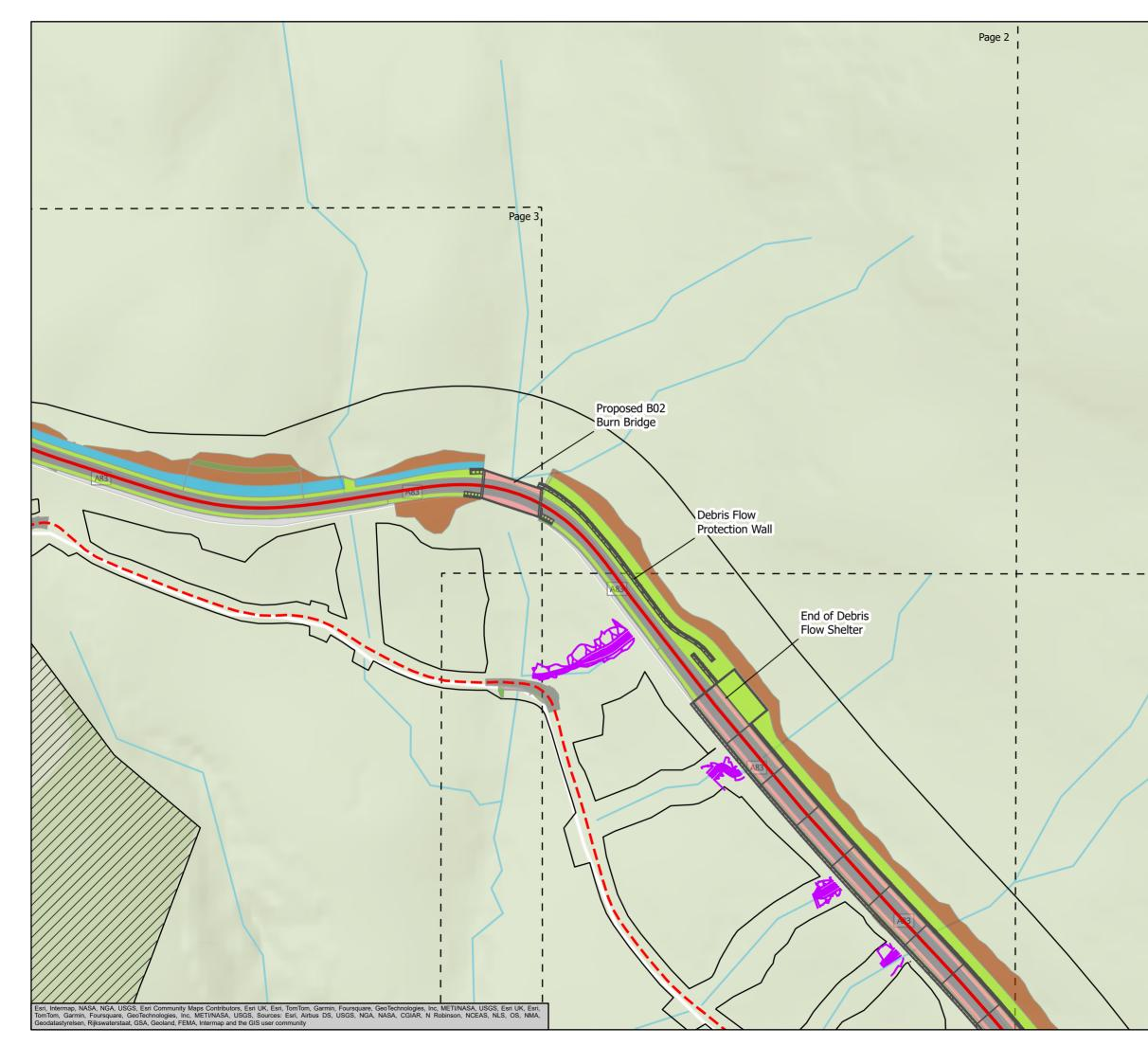
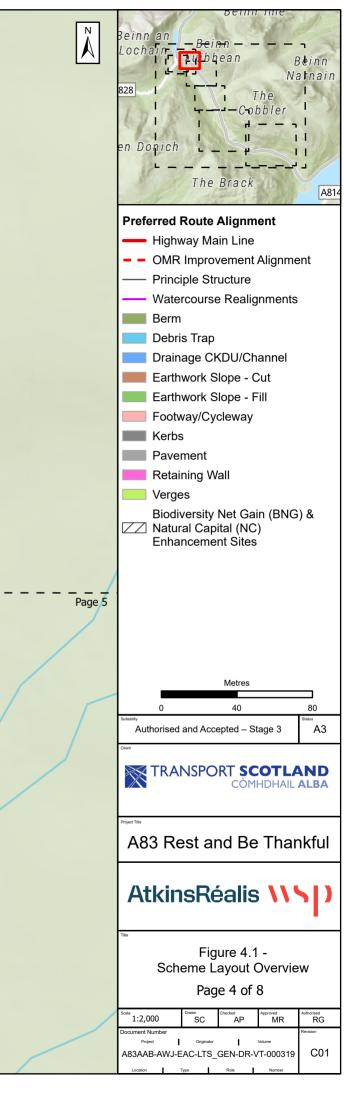


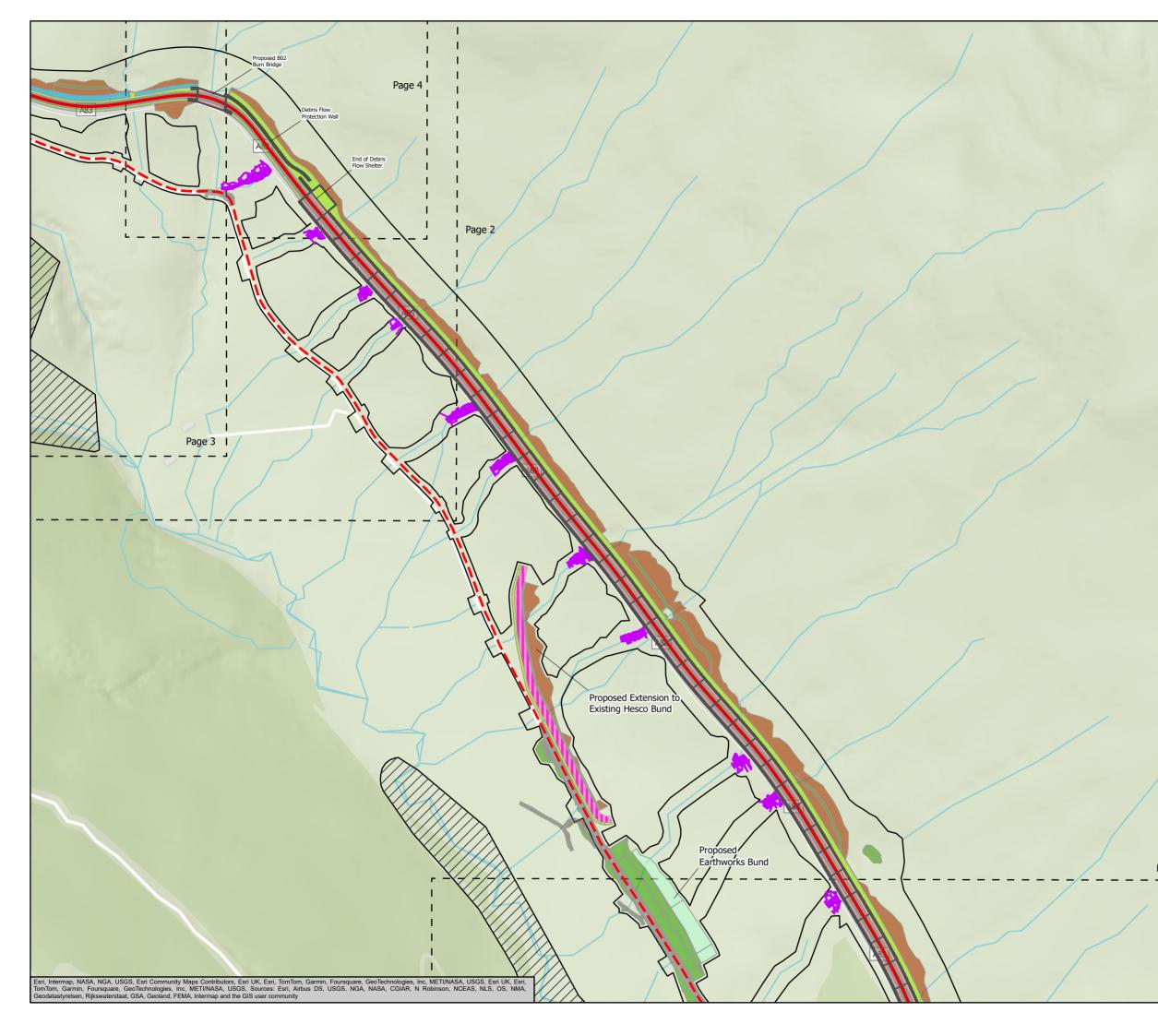
	bernii niie
Ĩ	Beinn an Lochain Beinn 19jibhean Beinn Narnain 828 I The I The I Cobbler I I I I The I I I I The I I I I The I I I I The I
	Preferred Route Alignment
	— Highway Main Line
Beinn Narnain	Highway Side Road SuDS Maintenance Access & Active Travel Link
	 OMR Improvement Alignment
927 m 🔨	— Principle Structure
A MARINE ST	Watercourse Realignments
	Berm
	Debris Trap
813 m	
	Drainage CKDU/Channel
5	Earthwork Slope - Cut
	Earthwork Slope - Fill Footway/Cycleway
1	Kerbs
	Pavement
	Retaining Wall
	Traffic Island
	Verges
	Hesco Barrier
	Biodiversity Net Gain (BNG) &
	Metres
	0 340 680 Subbility Authorised and Accepted – Stage 3 A3
	Authorised and Accepted – Stage 3 A3
	TRANSPORT SCOTLAND CÒMHDHAIL ALBA
	A83 Rest and Be Thankful
	AtkinsRéalis \\\\
	[™] Figure 4.1 - Scheme Layout Overview Page 1 of 8
	Scale 1:17,000 Drawn Checked Approved MR RG
m	Document Number Revision Project Originator Volume
	A83AAB-AWJ-EAC-LTS_GEN-DR-VT-000319 C01















Page 6

